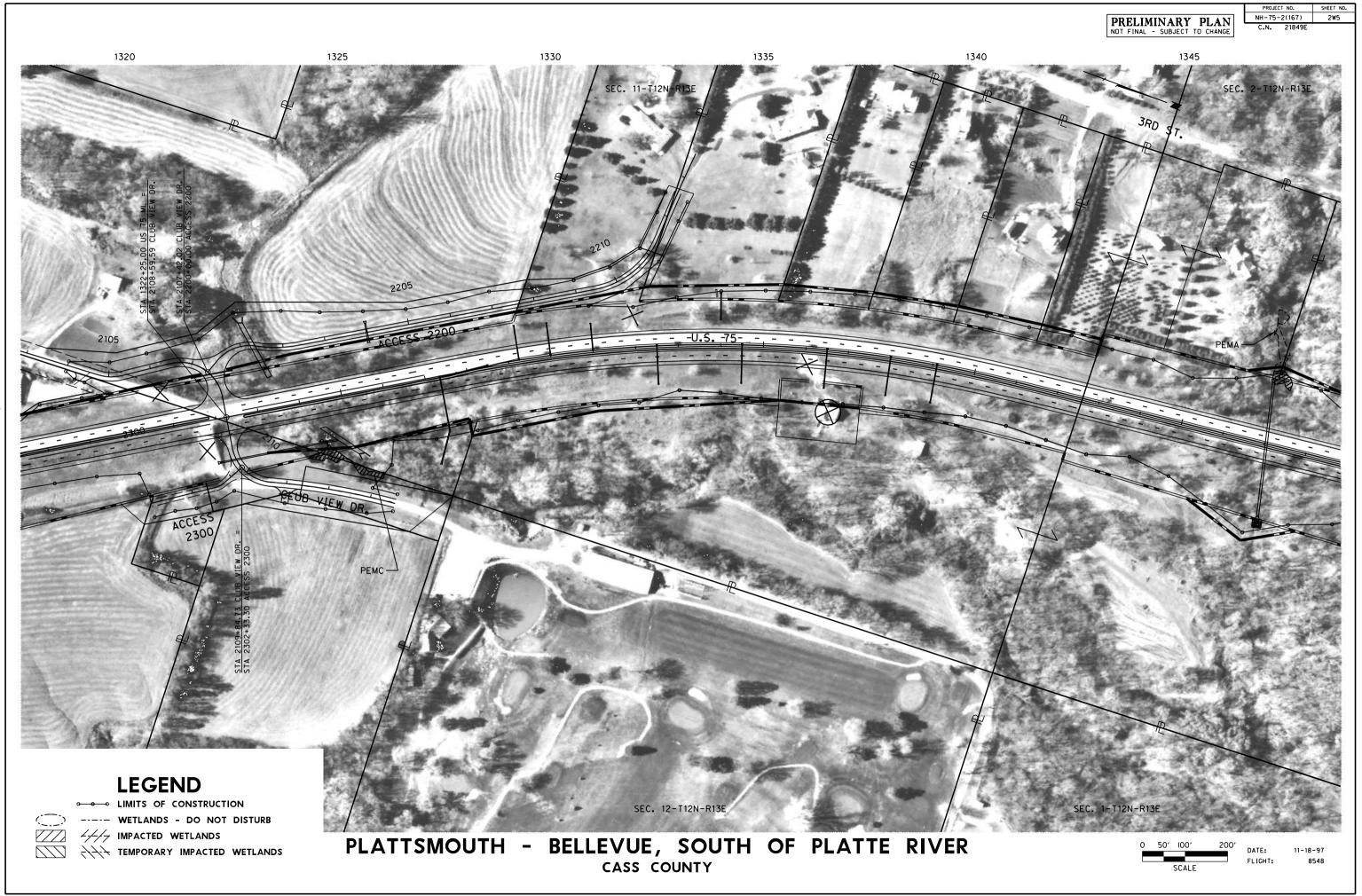



PLOT DATE: 12/23/2009 8:46:38 J USER: thorviel FILENAME: ...\21849eco02.dgn

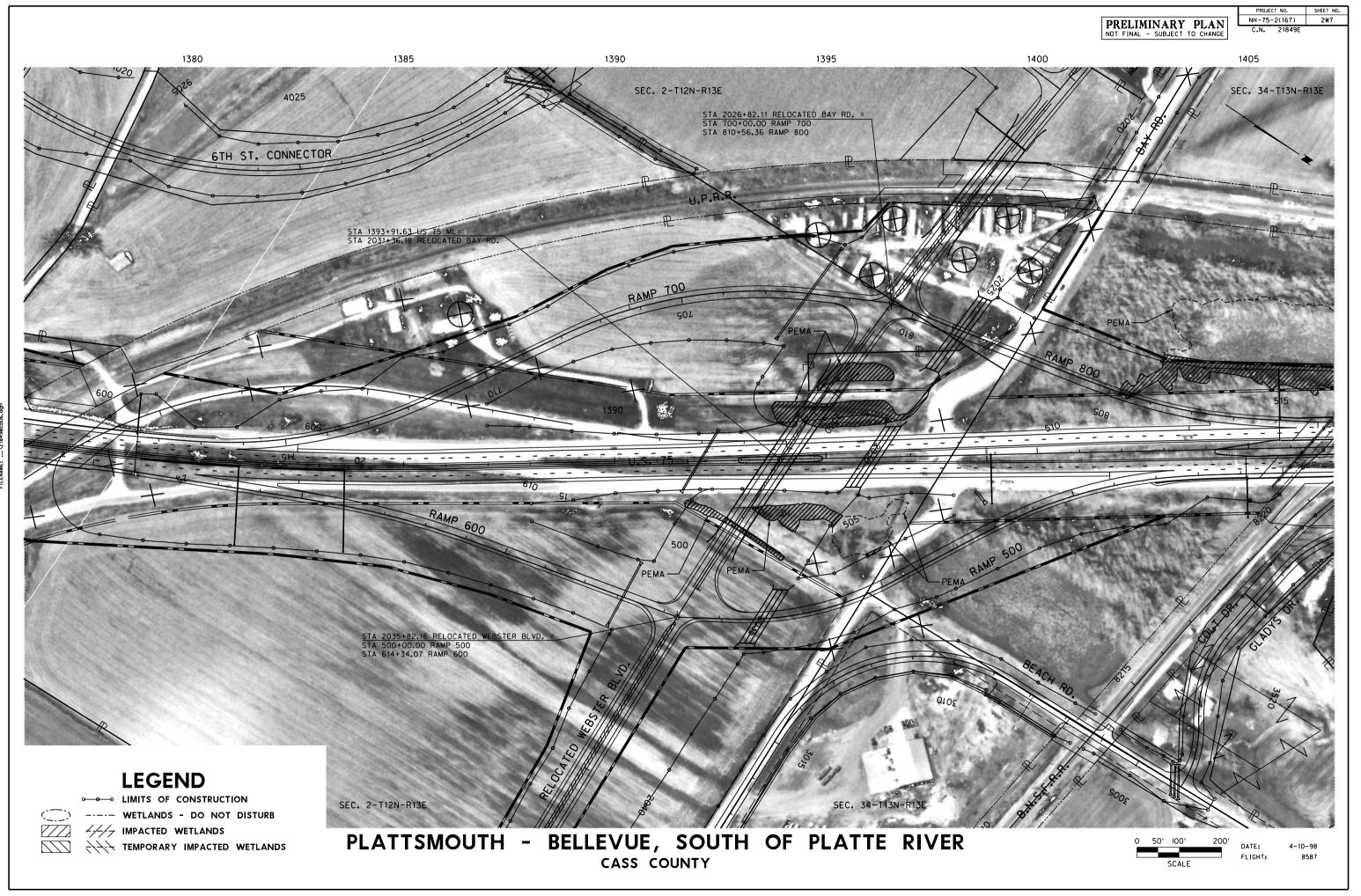
N




PLOT DATE: 12/23/2009 8:46:36 AM USER: thorviel FILENAME: ...\21849ecoD3.dgn



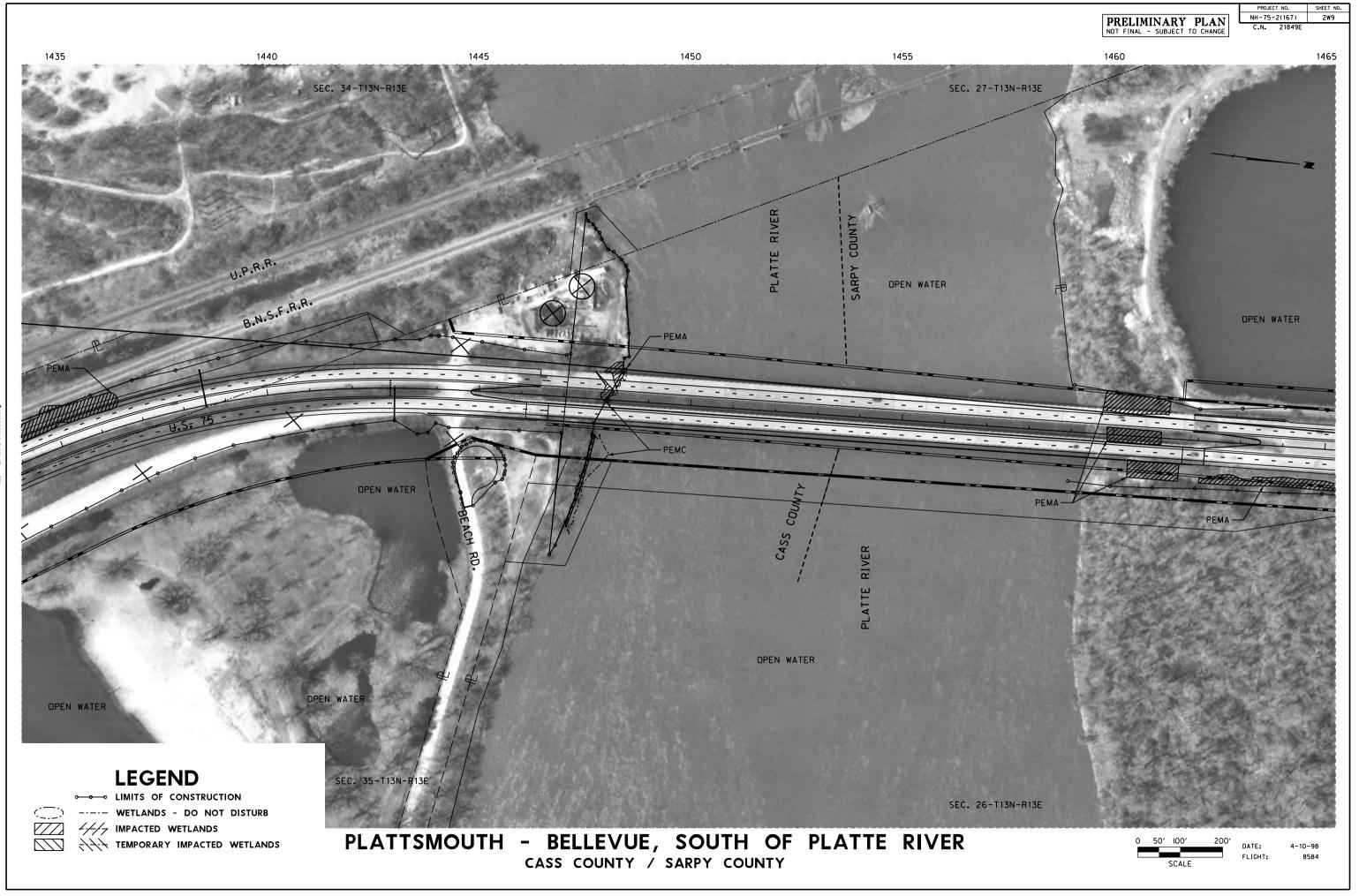




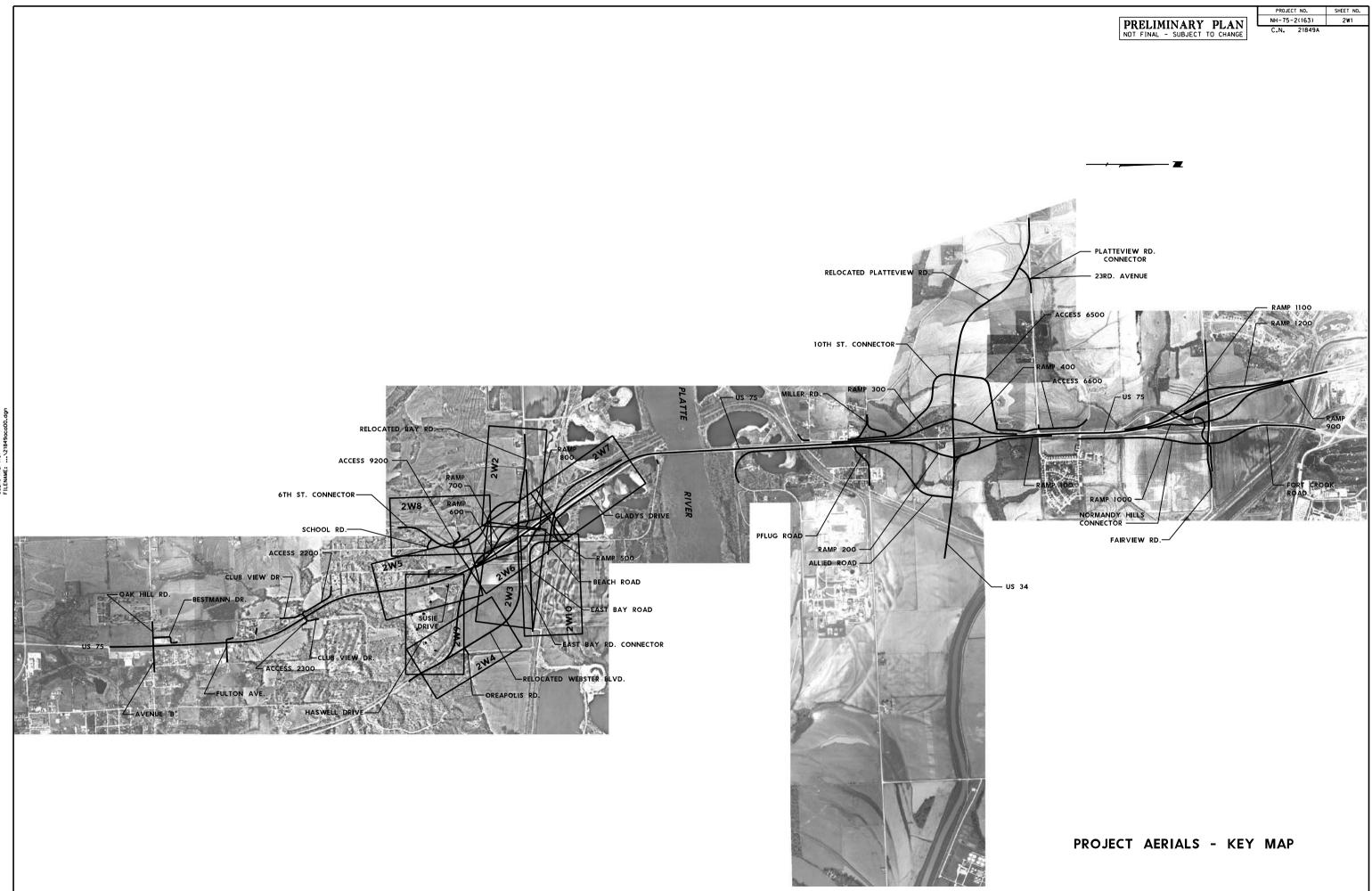
PLOT DATE: 12/23/2009 8:46:26 AM USER: thorviel FILENAME: ...\21849eco06.dgn






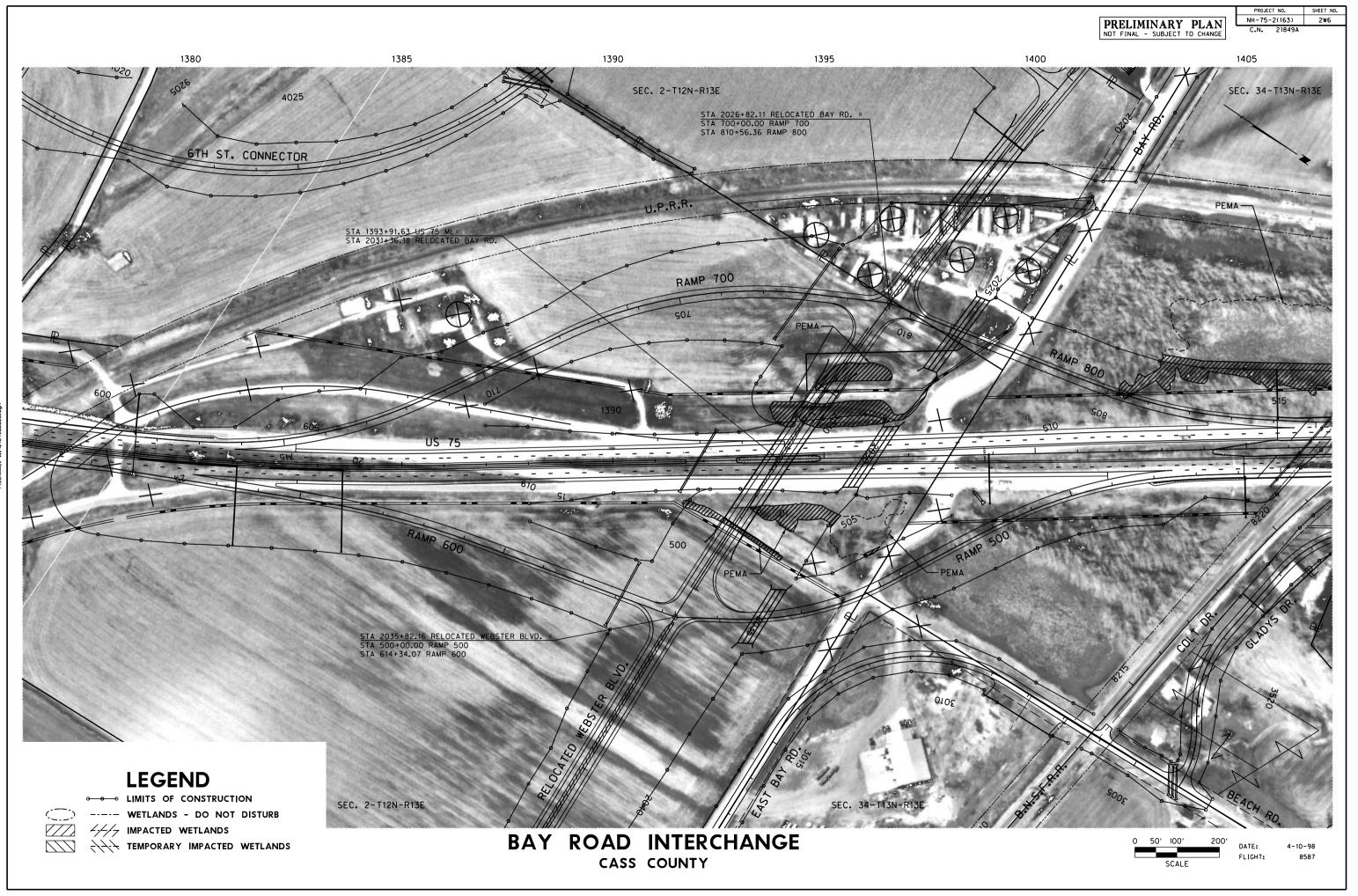



PLOT DATE: 12/23/2009 8:46:21 USER: thor viel FILENAME: ...\21849eco08.dgn



AM 8:47:11 .dgn PLOT DATE: 12/23/2009 USER: tnorviel FILENAME: ...\21849aca01



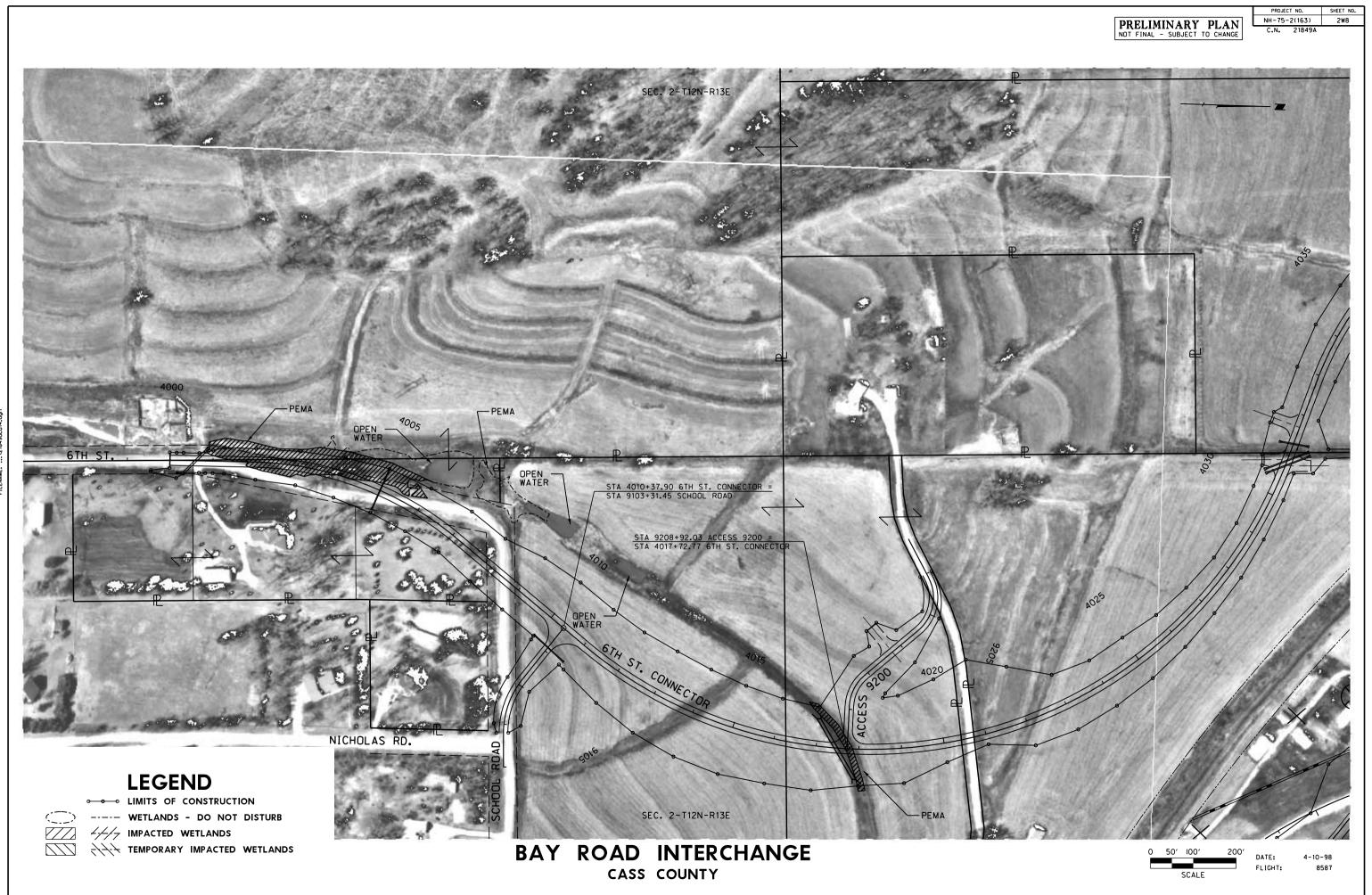




8:47: PLOT DATE: 12/23/2 USER: tnorviel FILENAME: .../2184








PLOT DATE: 12/23/2009 8:47:00 AM USER: thorviel FILENAME: ...\21849aca14.dgn



N




0	50′	100′	200′					
SCALE								

DATE: FLIGHT: 4-10-98 8587




PLOT DATE: 12/23/ USER: thorviel FILENAME: ...\218-



PLOT DATE: 12/23/2009 8:46:52 / USER: thorviel FILENAME: .../21849oco17.4gn

N





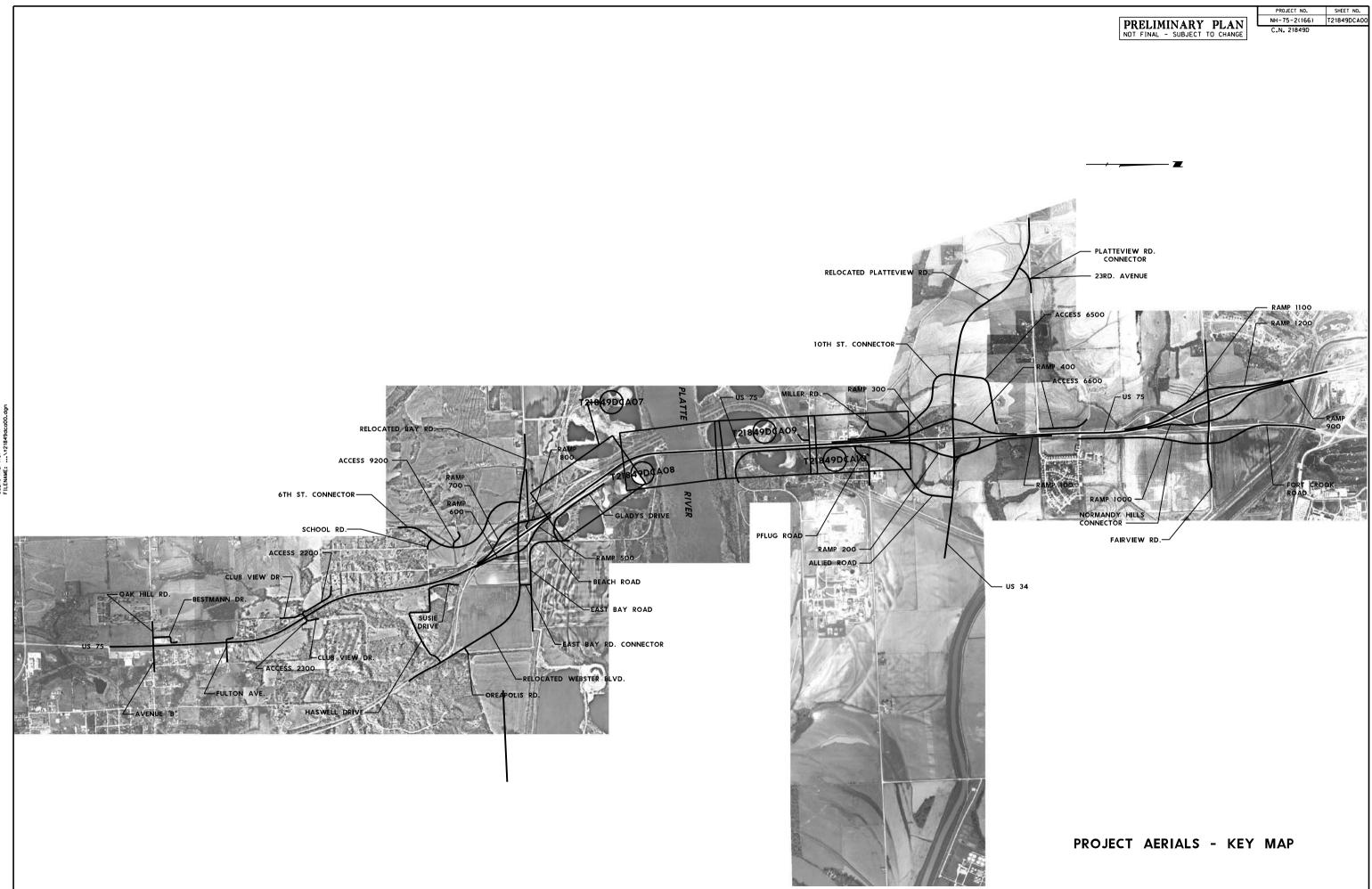



PLOT DATE: 12/23/2009 USER: tnorviel FILENAME: ...\21849aca1
















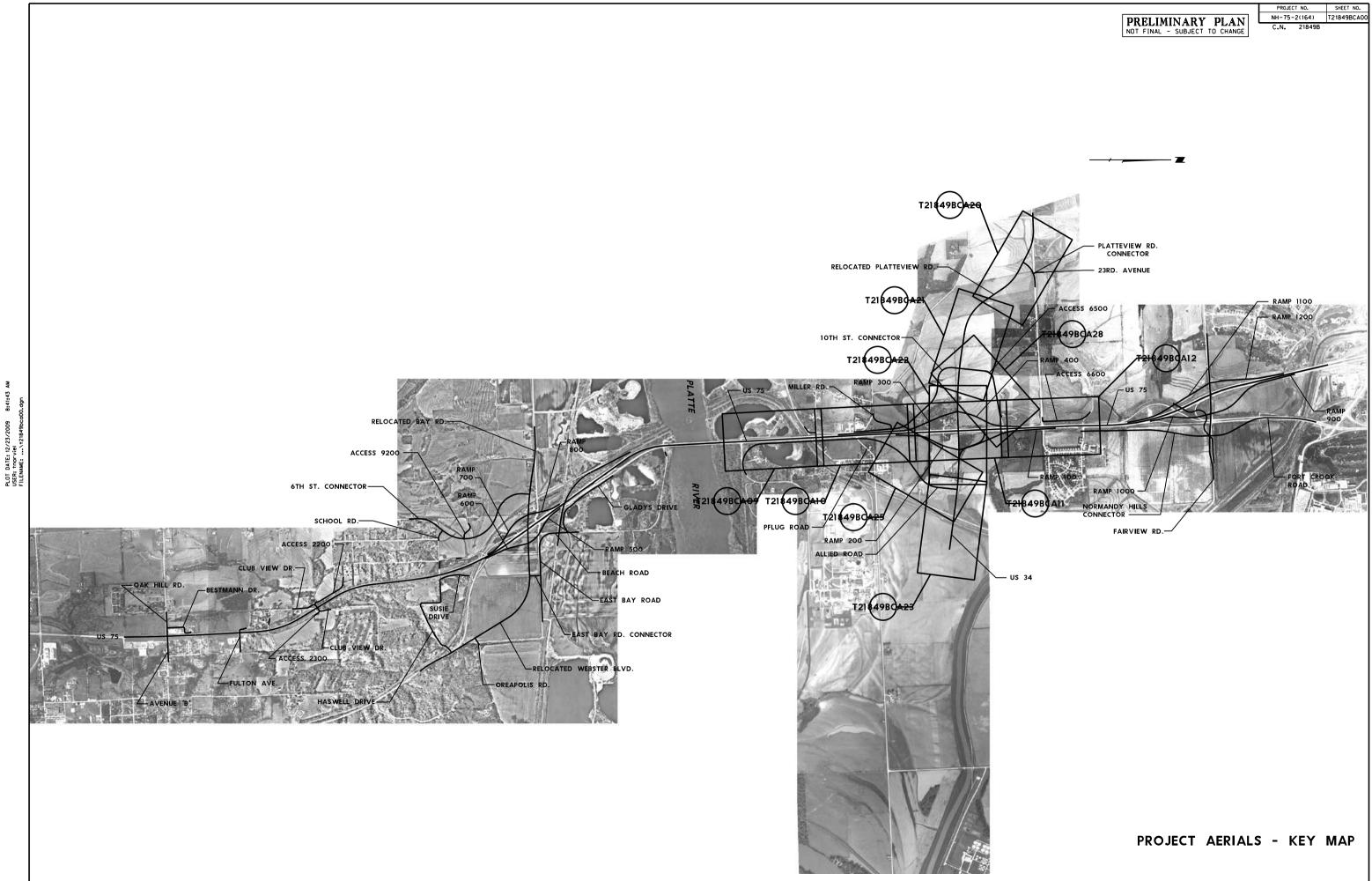


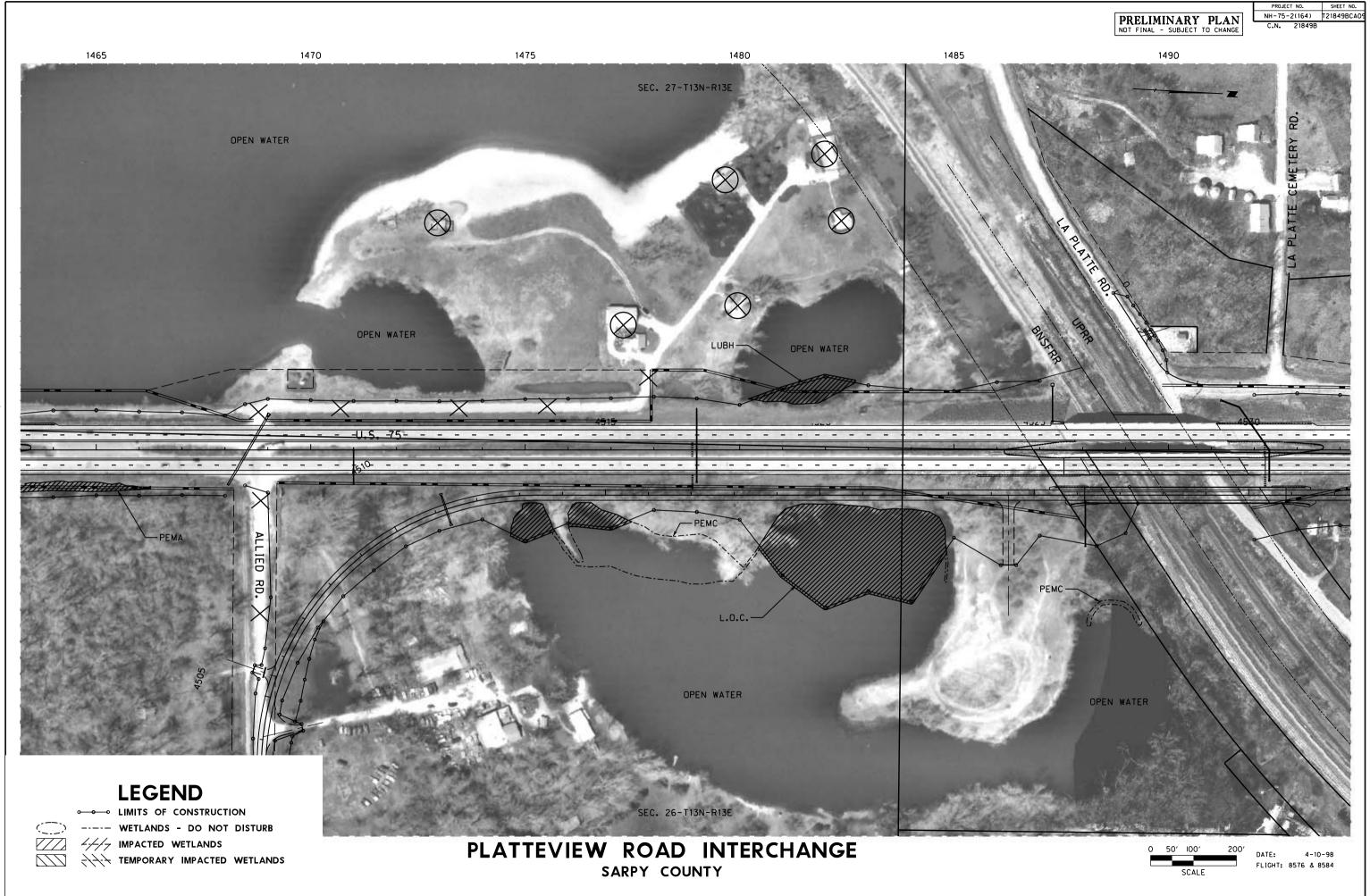
PLOT DATE: 12/23/2009 8:40:47 USER: thor viel FILENAME: ...\†21849dco08.4gn




PLOT DATE: 12/23/2009 8:40:45 AM USER: trnorviel FILENAME: ...\t21849dca09.dgn








AM 8:41:4 Ę, PLOT DATE: 12/23/2 USER: thorviel FILENAME: ...\t2184




PLOT DATE: 12/23/2009 8:41:40 AM USER: thor viel FILENAME: ...\+21849bcol0.dgn

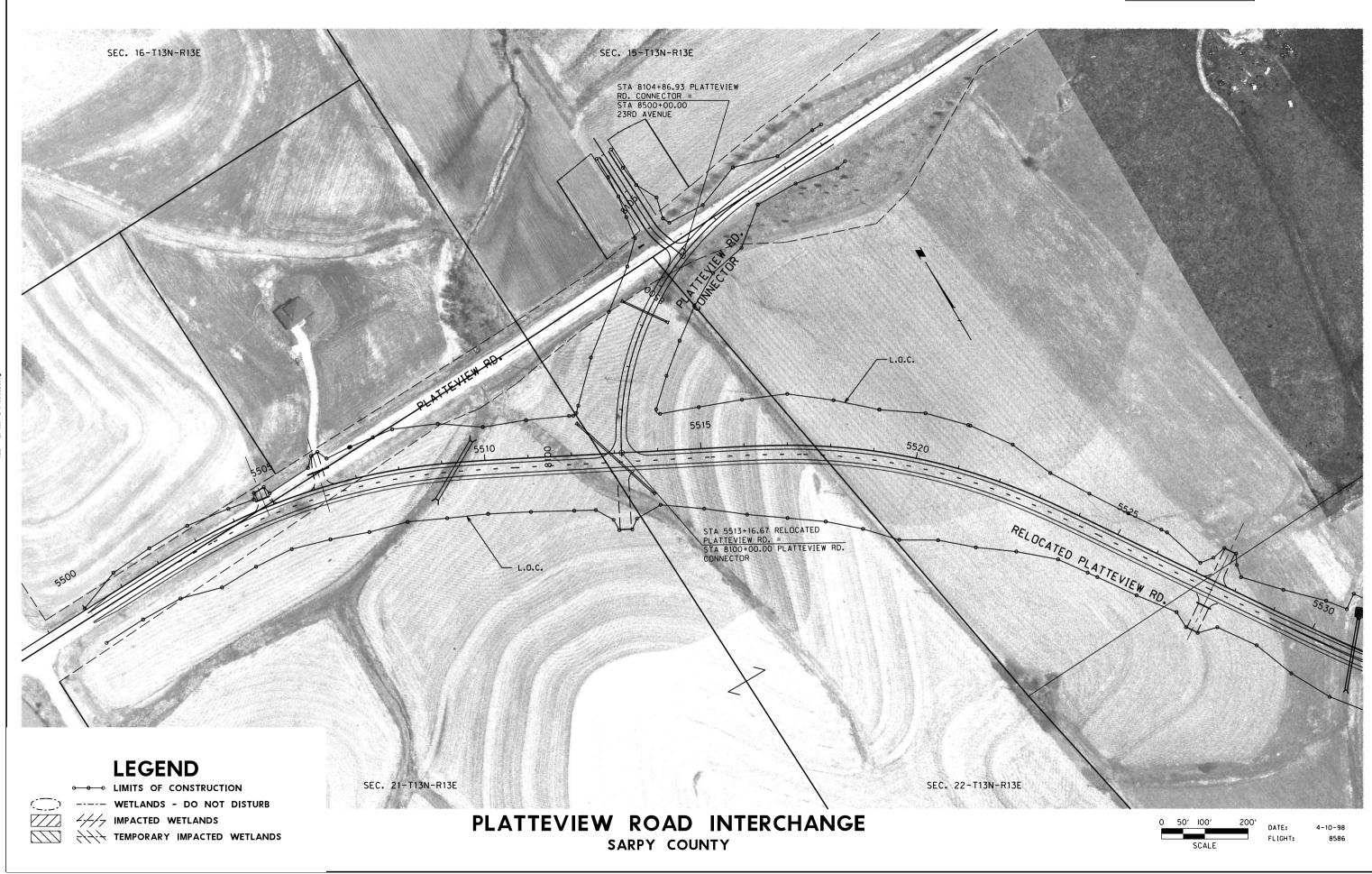




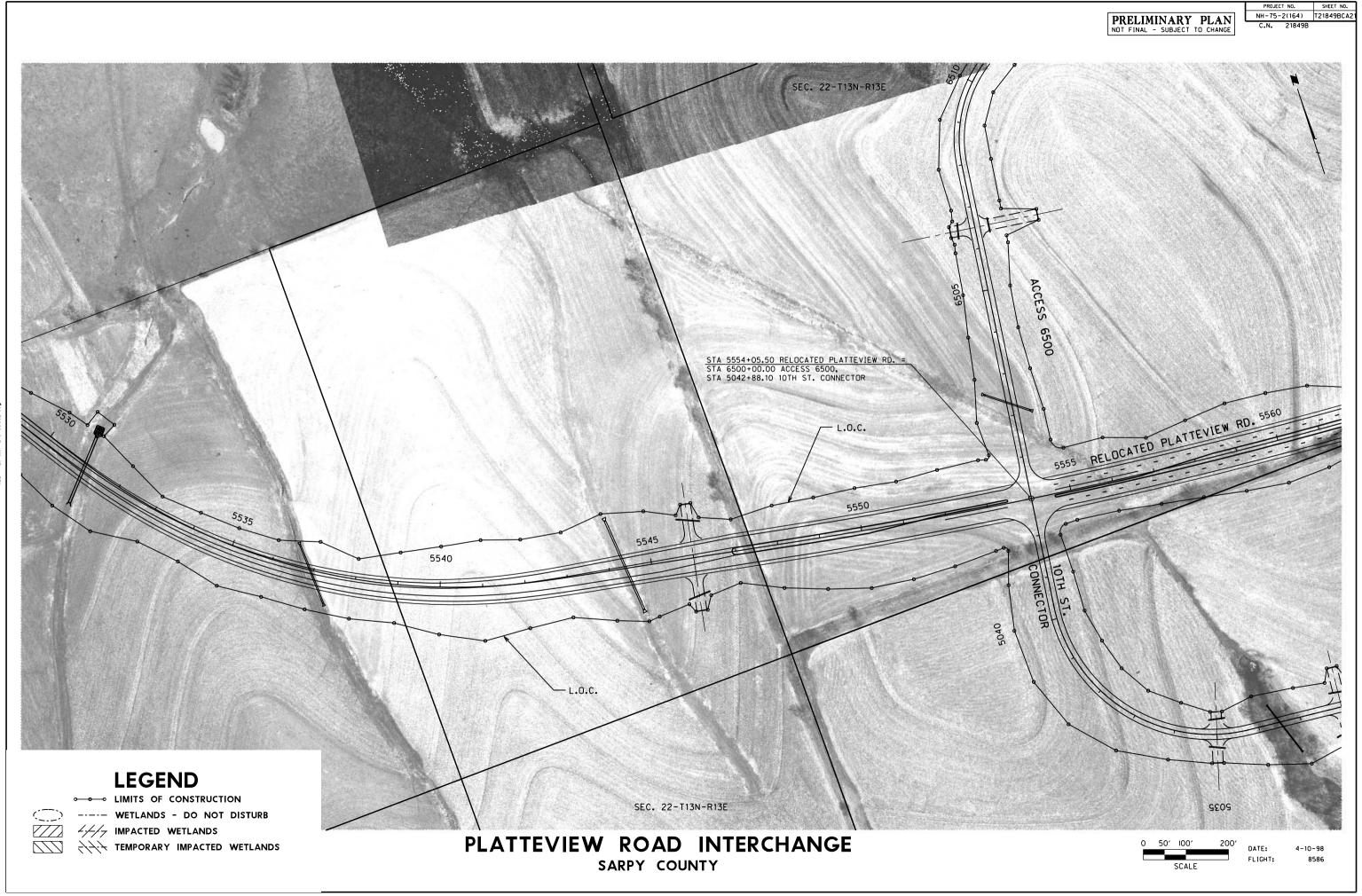
PLOT DATE: 12/23/2 USER: tnorviel FILENAME: ...\t2184

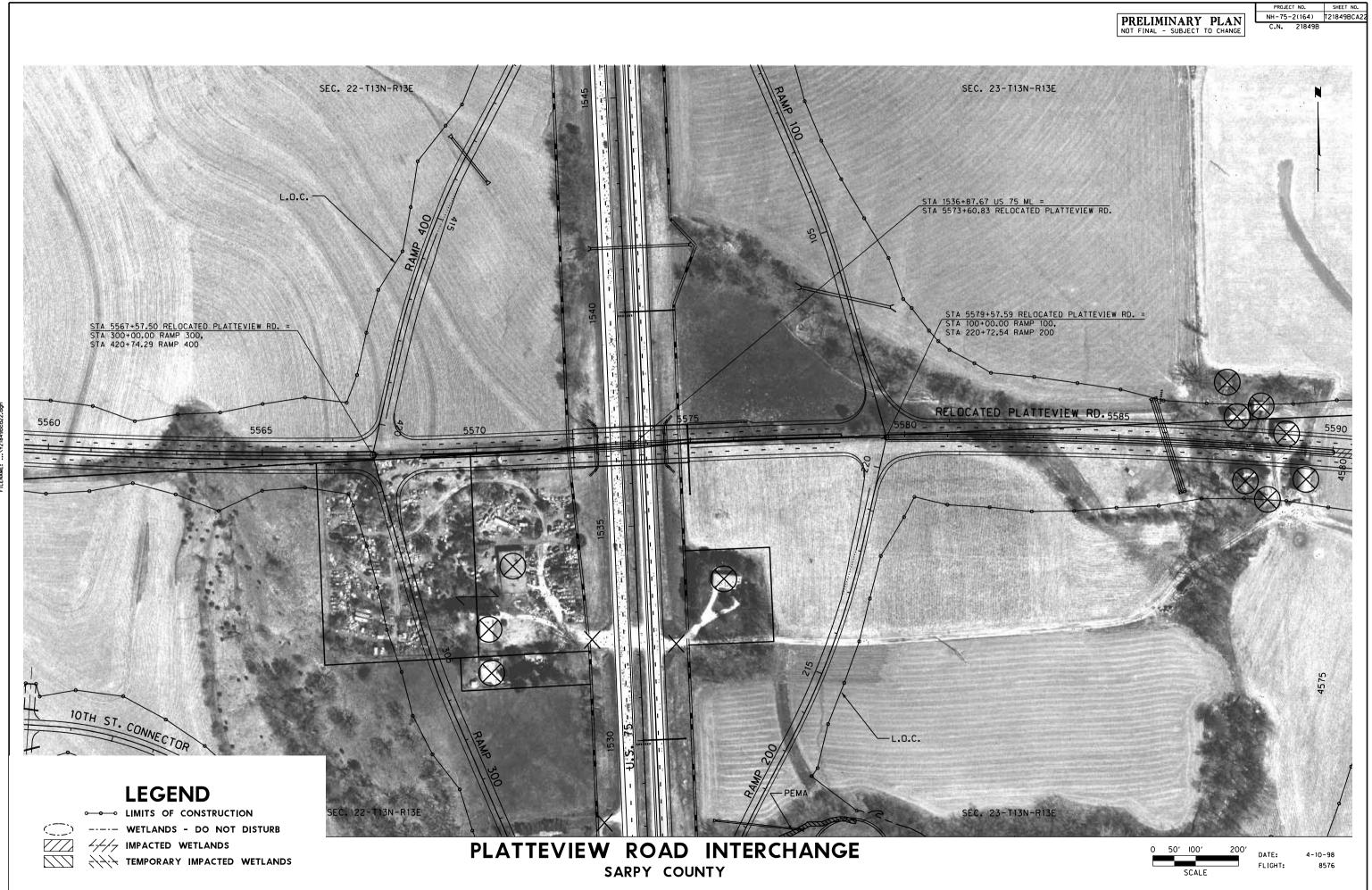




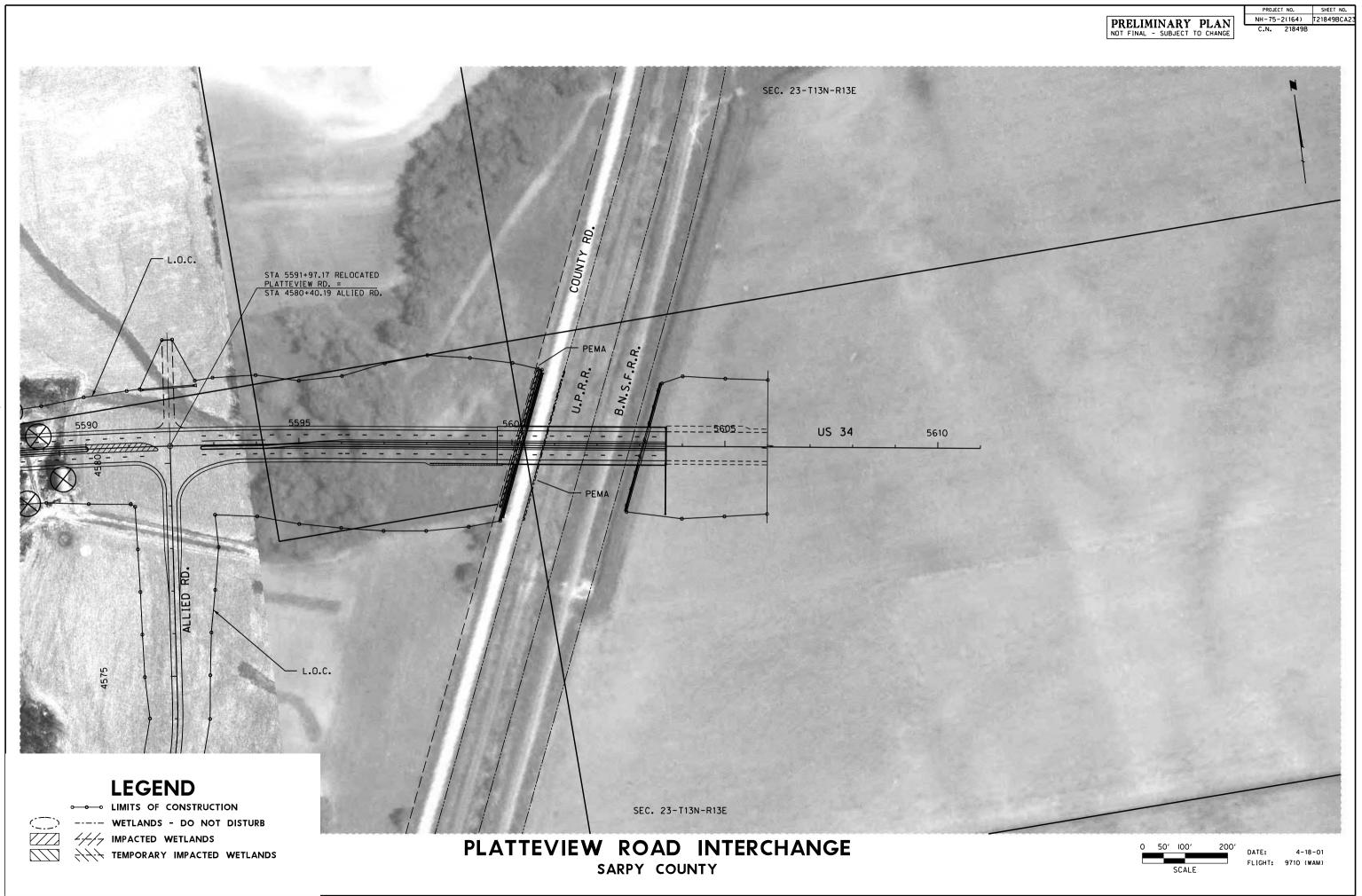




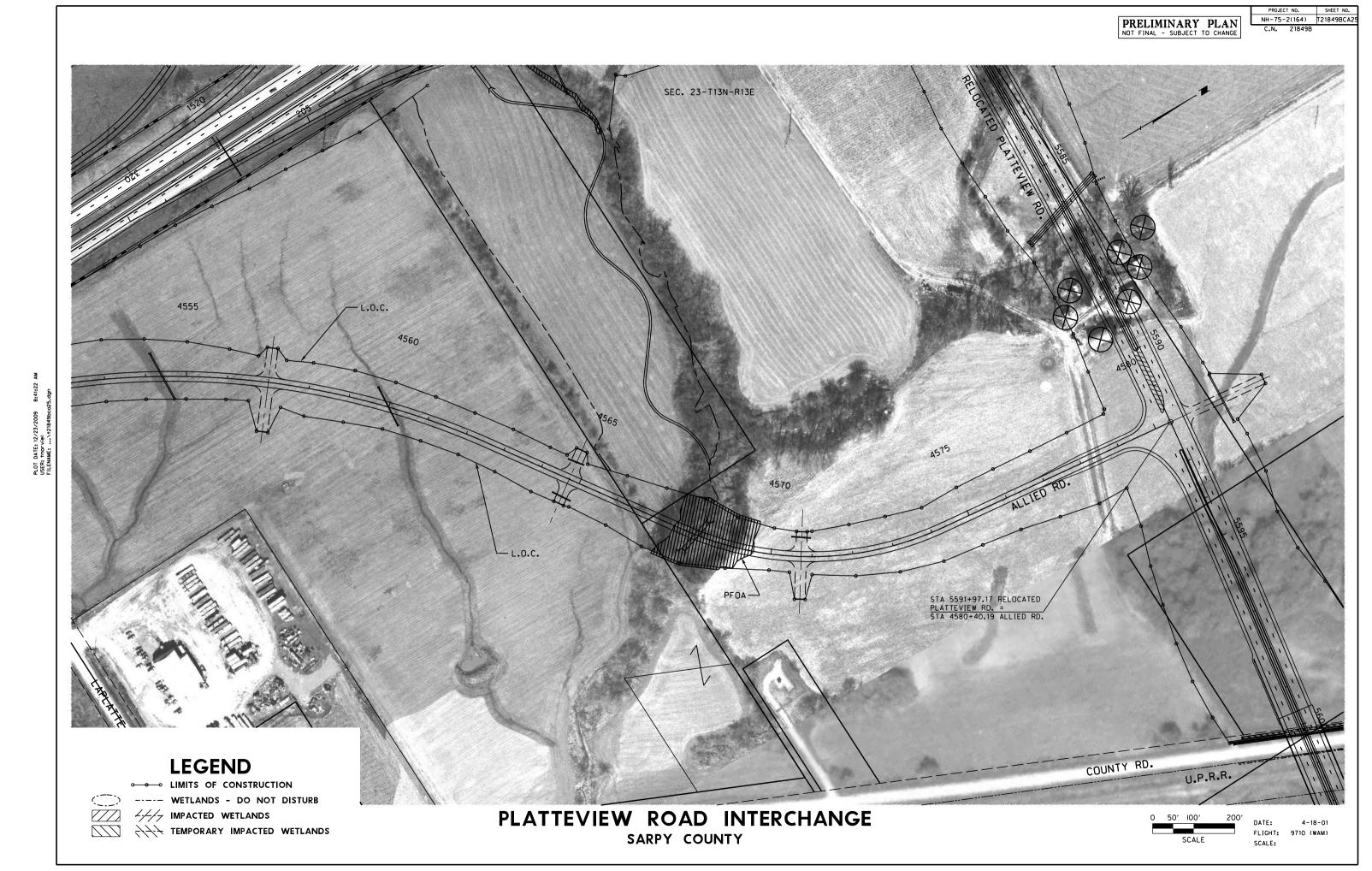


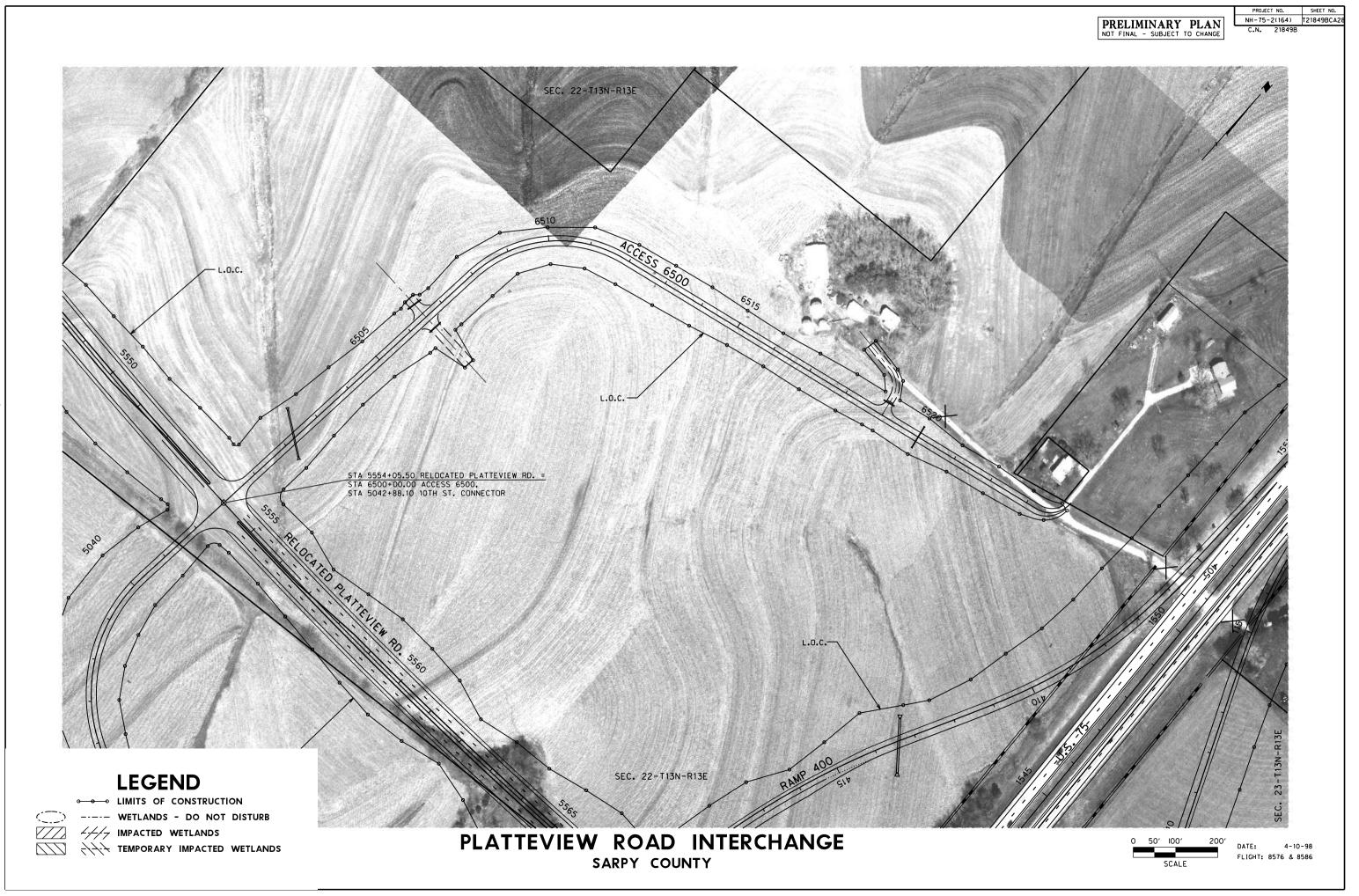


PLOT DATE: 12/23/2009 8:41:28 AM USER: thorviel FILENAME: ...\t21849bco22.dgn



PLOT DATE: 12/23/2009 8:41:25 AM USER: thorviel FILENAME: ...\t21849bco23.dgn






3




AM 8:41:13 0.dgn PLOT DATE: 12/23/2009 USER: thorviel FilENAME: ...\t21849ccd



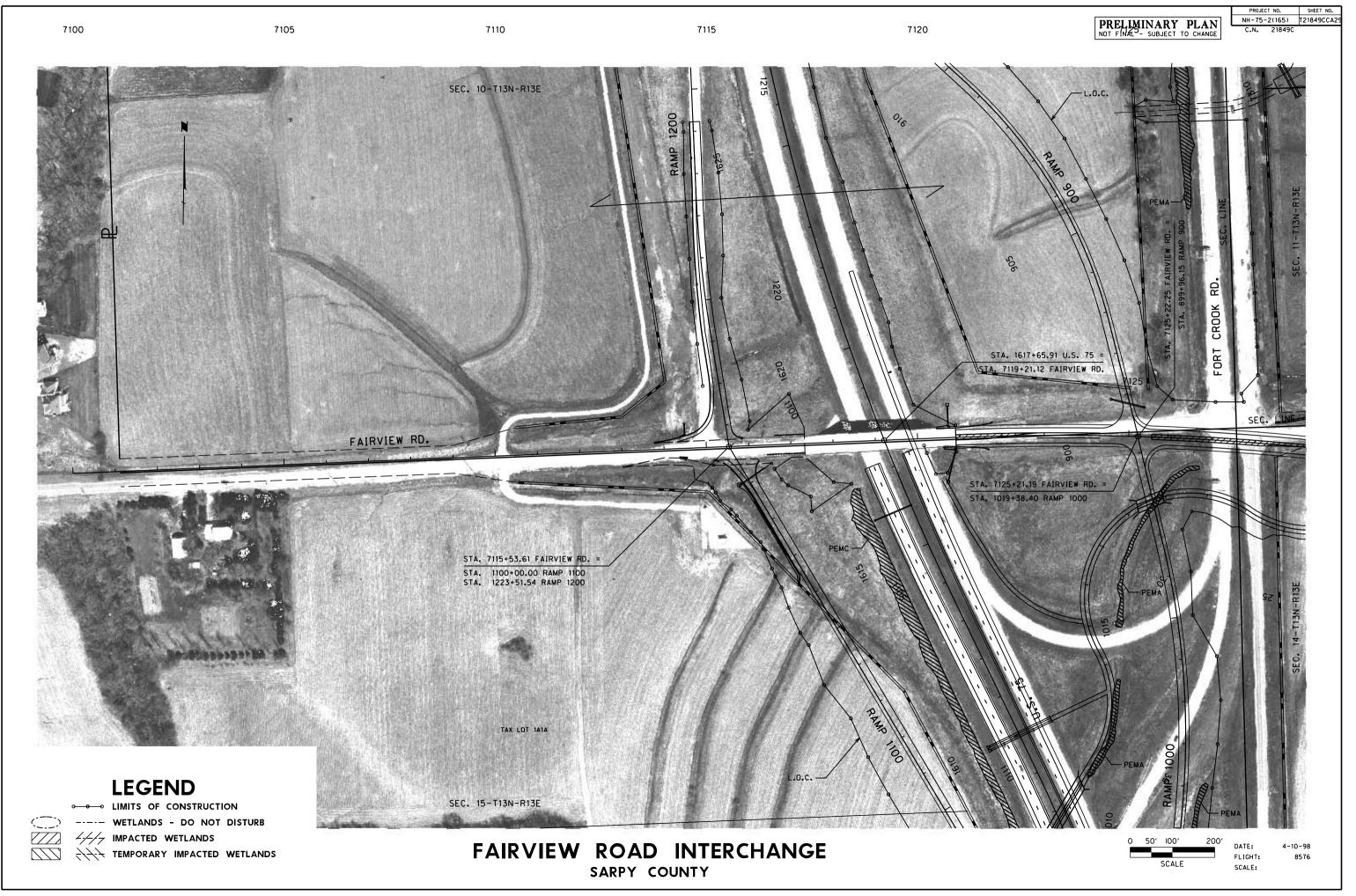









PLOT DATE: 12/23/2009 8:41:10 AM USER: thor viel FILENAME: ....\+21849cca13.dgn





N











FAIRVIEW ROAD INTERCHANGE SARPY COUNTY

0	50'	100'	200'	DATE:	4-10-98
				FLIGHT:	8576
SCALE				SCALE:	0510
				SCALE:	





PLOT DATE: 12/23/2009 8:40:58 USER: thor vie! FILENAME: ....\t21849cco33.dgn

N